

# Part D: Specification and Selections

Contents

1.0 General Specification2.0 Selections

Part D: 'Specification and Selections' outlines material selections, design components and their associated considerations, and specifications of the streetscapes, and designated POS areas.



### COCKBURN COAST PUBLIC REALM GUIDELINES - JULY 2014



### 1.0 General Specification and Requirements

### Part 1 - Vision

To create a vibrant landmark destination that is connected, diverse and accessible.

				ADDRE	SSED
ITEM	FUNCTION	DESIGN INTENT	CONSIDERATIONS/OBJECTIVES	Y	Ν
1.0	Furniture and Fixtures				
1.1	Generally 'Furniture and	Provide elements that embody the industrial	Ensure that the significant coastal exposure of this precinct is addressed in both material selection and furniture placement		
	Fixtures' refers to all outdoor furniture	and military heritage of the area through form and material selection.	Ensure that potential vandalism issues are addressed to minimise on-going maintenance costs		
	and fixtures included	Ensure appropriate	Comply with all relevant Australian Standards		
	within the public realm intended for	placement of thematic	Ensure all furniture and fixtures are readily available from local suppliers or distributors.		
	public use.	selections as per Parts B and C of the PRDG. These elements are critical to establishing the identity of each precinct and sub- precinct	Custom elements must: - use readily available local materials - meet all construction and safety standards - meet the thematic requirements set out in this document - minimise maintenance - embody design excellence		
			Equal access should be considered in the selection of furniture. Preference will be given to furniture that is accessible for wheelchair-bound visitors.		
			Furniture is to be located where appropriate for its function. CPTED principles to be considered in the placement of furniture.		
			Preference will be given for furniture designs that employ sustainable materials		

ITEM	FUNCTION	DESIGN INTENT	CONSIDERATIONS/OBJECTIVES	ADDRESSED		
	TUNCTION		CONSIDERATIONS/OBJECTIVES	Y	Ν	
2.0	Lighting					
	Generally	Lighting is a key	Comply with all relevant Australian Standards			
	'Lighting' refers to public lighting within	component of the activation and livability of the area. Careful	Ensure all lighting poles and fixtures are readily available from local suppliers or distributors.			
	the public realm,	consideration should be	Lighting is to be low energy use, long life LED lighting.			
	including but not limited to:	given to the placement,	Designer must refer to the City of Cockburn - Open Spaces Lighting Guidleines			
	- Area lighting - Pedestrian lighting	aesthetics and management of design choices to ensure the	Ensure that potential vandalism issues are addressed to minimise on-going maintenance costs			
	- Feature lighting	lighting design fulfills	Area lighting is not to be located within 10m of residential properties (streets excluded)			
	- Sports lighting - Solar lighting	the safety and activation requirements.	Lighting adjacent to bushland is to be located and specified to minimise light spill into habitat areas.			
			A 'PE' cell and timer control system is to be installed for all lighting. All control gear is to be easily accessible for maintenance			
			Only fittings specifically designed for outdoor conditions shall be used			
			In-ground feature lighting is to be installed flush with the surrounding surface, but is not supported on streetscapes. To be installed only around areas of interest.			
			Preference to be given to lighting powered by renewable energy sources (solar and wind)			
			CPTED principles to be considered throughout the design			



ITEM	FUNCTION	DESIGN INTENT	CONSIDERATIONS/OBJECTIVES	ADDRE	SSED
	FUNCTION	DESIGN INTENT	CONSIDERATIONS/OBJECTIVES	Y	Ν
3.0	Play Spaces				
	Generally	Play spaces are to be	Comply with all relevant Australian Standards		
	'Play space' refers to areas within a landscape of which the primary function is to provide play value	multi functional and cater to a variety of age groups and abilities. Play spaces are key to the activation, education and livability	Play spaces are to be designed to encourage a variety of sensory experiences and will incorporate various play opportunities including: - active / physical play - cognitive play - social play		
	for children	of the development and should embody the thematic components of	Equal opportunity for access should be considered in the design and location of play spaces.		
		each precinct.	Play spaces should provide risk and challenge, however are safe and free of hazards.		
			Play spaces are to be located a minimum of 8m away from roads and water bodies.		
			Both custom and off-the-shelf play equipment may be included in a play space		
			Locate play spaces to ensure adequate shade provision. Design to minimise the necessity for solid or tensile shade structures where possible		
			Play spaces to be designed to accommodate a variety of age groups. However consideration to be given to ensuring sufficient separation between user groups to avoid conflicts.		
			Preference is to be given to washed play sand and play mulch over wet-pour rubber soft fall		
			CPTED principles to be considered throughout the design		
			Maintenance and emergency services access to play space areas should be incorporated into the placement of play space areas		

PO78 COCKBURN COAST PUBLIC REALM GUIDELINES – JULY 2014 Document Set ID: 5546663

Version: 1, Version Date: 31/01/2017

ITEM	FUNCTION	DESIGN INTENT	CONSIDERATIONS/OBJECTIVES	ADDR	ESSED
	FUNCTION	DESIGN INTENT	CONSIDERATIONS/OBJECTIVES	Y	Ν
4.0	Public Art				
	'Public Art' refers to artworks within the	Public Artworks are to be designed to	Refer to Appendix A: Place Partners document 'Place Making Strategy for guidelines.		
	public realm, including but not limited to:	express the cultural and historical past of the site,	All artworks should comply with Australian Standards		
	- Sculptures -Lighting Installations	specifically highlighting areas of interest as well	All artworks should be designed to encourage a variety of sensory experiences		
	- Temporary interventions	as helping form precincts within the development.	All artworks should be designed to promote the historical, social and cultural context of the site		
	- Way Finding - Landmark Artworks		All artworks should contribute to creating a sense of place within the various precincts as well as specific areas of interest		
	- Landscape Art - Built form interventions	educating and way finding, and enhance the overall cultural aspect of	Should have area lighting to the appropriate standards. Refer to Item 2.0: Lighting for further information		
	- Gateway Icons - Interpretative	the development.	Ensure universal access is accommodated where required.		
	artworks		Access for maintenance is considered		
	- Heritage Markers - Way Finding		All sculptures to be constructed shall obtain a Certificate of Design Compliance by an independent registered building surveyor prior to lodging a building permit application		







ITEM	FUNCTION	DESIGN INTENT	CONSIDERATIONS/OBJECTIVES	ADDR	ESSED
				Y	N
5.0	Signage				
	Signage' refers to all permanent and	Signage is to be designed in such as	All signage should comply with the appropriate standards		
	temporary within the development, including but not limited to:	way that it assists with the functionality of the development, both internally and	Signage for advertising purposes shall be of a temporary nature and subject to planning approval		
	- Way Finding - Interpretive signage	the broader area ie Fremantle, Kwinana, Port Coogee	Ensure that potential vandalism issues are addressed to minimise on-going maintenance costs		
	- Advertising		Materials proposed shall be durable and hard-wearing, sustainable and readily available from local sources		
	- Marketing		ITOM LOCAL SOURCES		
6.0	Structures				
	Generally	Structures	Comply with all relevant Australian Standards		
	Structures refer to all vertical built form		All structures to be constructed shall obtain a Certificate of Design Compliance by an inde- pendent registered building surveyor prior to lodging a building permit application		
	elements within the public realm		Materials proposed for use in structures shall be durable and hard-wearing, sustainable and readily available from local sources		
			Ensure siting of structures considers: - universal access - views to and from the structure - servicing requirements		
			Structures are to incorporate the character intent of the precinct		
			Ensure structures allow for all weather conditions		
			Incorporate 3phase power connection and water connection into each shelter		

				ADDR	ESSED
ITEM	FUNCTION	DESIGN INTENT	CONSIDERATIONS/OBJECTIVES	Y	Ν
7.0	Surface Treatments (Hard)				
	Generally		Comply with all relevant Australian Standards		
			Adhere to the themes, colours and materials as indicated in this document		
			Provide high quality functionality without compromising the aesthetic standards required		
			All paved surfaces are to be graded to drain to turf and planting areas		
			Paths are generally to be located to accommodate natural pedestrian desired lines of travel		
			All concrete, asphalt and paving within the public realm shall be designed to be trafficable by maintenance vehicles		
			Paving areas and pedestrian paths shall be a minimum width of 1500mm. Designated dual-use (pedestrian and cyclist) paths shall be a minimum width of 3500mm.		
			Loose granular surfaces are not supported for pedestrian areas, unless stabilised		
			Be cost effective in supply, installation and ongoing maintenance		
			Ensure liaison with infrastructure engineers to minimise conflicts between services and paved areas		
			Transitions between precincts to be based on the design rational establishes in this document		



P081

 $\mathbf{n}$ 



ITEM	FUNCTION	DESIGN INTENT	CONSIDERATIONS/OBJECTIVES	ADDRI Y	ESSED N
8.0	Surface Treatments (Soft)				
	Generally	The softworks elements	Adhere to the themes and aspirations as indicated in parts B and C of this document		
	Soft surface treatments refers to	of the project have been designed to ensure a distinctive and coherent	Ensure liaison is undertaken with services, alignments/pits, crossover locations and lighting		
	all trees, shrubs and grass surfaces that form part of the public	sense of place, character and image for the	Ensure existing vegetation to be retained is protected and managed during construction		
	realm	Cockburn Coast. The provision of a sustainable and high integrity soft landscape	Review the availability of plant stock early in each development phase and assess the need for contract growing/per-ordering		
		is critical to the definition of the project. In this	Ensure planting does not compromise vehicle sight lines or pedestrian/cyclist safety		
		regard emphasis has been placed on the use of	Ensure maintenance requirements are considered within the design		
		climatically appropriate species that respond to the micro-climate	Ensure planting is designed to minimise water consumption where possible		
		conditions produced by the development and provide	Salvaging of materials unable to be retained during construction is preferred		
		a high level of amenity within the public realm.	Crime Prevention Through Environmental Design (CPTED) principals shall be considered in the design		

PO82 COCKBURN ( Document Set ID: 5546663 Version: 1, Version Date: 31/01/2017

COCKBURN COAST PUBLIC REALM GUIDELINES - JULY 2014

ITEM	FUNCTION	DESIGN INTENT	CONSIDERATIONS/OBJECTIVES	ADDR	ESSED
	FUNCTION	DESIGN INTENT	CONSIDERATIONS/OBJECTIVES	Y	Ν
9.0	Water Elements				
	Generally	The design of water	Comply with all relevant Australian Standards		
		elements needs to be considered on a	Ensure filtration/aeration/circulation of water is adequate to provide an acceptable level of water quality for the proposed purpose		
		location-by-location basis. Potential water features and drainage	Ensure gradients into water bodies (permanent and seasonal) are at 1:4 for a minimum of 3 metres		
	ai id of va	areas have been	Ensure water depths do not exceed 400mm at edges for a minimum of 1 metre at edges		
		identified for a number of locations within the various precincts. These elements are critical to	Ensure water bodies have adequate balustrading to address safety issues where the above requirements of water edge depths and slope gradients into water bodies cannot be achieved		
		the character, ecology and activation of the	Ensure pump and filtration systems are adequately housed to reduce noise issues (to Australian Standards) and are visually integrated into the surrounding landscape		
		spaces.	Provide edge treatment appropriate to use, which provides highest quality aesthetic outcome		
			Ensure that potential vandalism issues are addressed to minimise on-going maintenance costs		
			Ensure best practice Water Sensitive Urban Design principles are embedded in all design outcomes		



COCKBURN COAST PUBLIC REALM GUIDELINES – JULY 2014 PO83



# D) SELECTIONS

### 2.0 Selections - Robb Jetty

Vision -Seamless - Soft - Intimate

The Robb Jetty Precinct will draw on the industrial, agricultural and military heritage of the site to inform how the spaces are created and feed into the adjacent landscape precincts.

It will look to utilise views towards the west to maximise a response from the proposed building developments.

Other key ideas include:

- Seamless the intent is to ensure a seamless integration with the surrounding Precincts, ensuring major transport divides are mitigated through smart design
- Soft integrate a soft palette that reduces the impact of the built environment and creates habitable spaces and streetscapes that promote a pedestrian friendly atmosphere
- Intimate create spaces that are inviting and cause people to pause and ponder"

### Furniture and Fixtures BBQ

ROBB JETTY MAIN ST	BRT LOCAL ROAD	COCKBURN ROAD	GREEN ST	POS ST	LOCAL STREETS	RAILWAY ROAD	ROLLINSON ROAD	LANE WAYS	<b>BEACH SIDE PLAZA</b>	DISTRICT PARK	HERITAGE PLAZA	WEST GREEN LINK	GREEN LINK PLAZA	GREEN LINK WEST	GREEN LINK EAST	FORESHORE PARK	MCTAGGART PARK
									$\checkmark$	$\checkmark$		$\checkmark$	$\checkmark$	$\checkmark$	$\checkmark$		$\checkmark$
				A	DD	RES	SEC	)?						YE	S / N	10	



### DESIGN INTENT

 To provide BBQ's that are in keeping with the thematic character of the precinct of sub-precinct

### CONSIDERATIONS/OBJECTIVES

- Incorporate the character intent of the precinct/subprecinct within the BBQ selection or design
- Ensure BBQ material is of an appropriate durability for location
- Consider mitigating 'hot to touch' surfaces
- Consider lockability of access doors
- Consider location to roads/accessibility/potential views back to ocean

### MATERIAL OPTIONS

- Exposed Concrete
- Stone
- Tile
- Steel

### FINISH

- Class 2 finish Concrete
- Rough cut/sawn
- Glazed
- Galvanised/Stainless Steel

PO84 COCKBURN COAST PUBLIC REALM GUIDELINES – JULY 2014 Document Set ID: 5546663 Version: 1, Version Date: 31/01/2017

### Balustrade



### **DESIGN INTENT**

 To provide balustrades that are robust, functional and easily maintained.

### CONSIDERATIONS/OBJECTIVES

- Incorporate the character intent of the precinct/subprecinct within the balustrade design
- Ensure balustrade material is of an appropriate durability for location
- Finish to all balustrade systems to be minimum standard Hot dip galvanised steel.

### MATERIAL OPTIONS

Steel

### FINISH Powder coat

- Hot Dip Galvanised
- Stainless Steel

Timber

### **Bike Racks**



### DESIGN INTENT

- To provide bike racks which are functional and easily maintained
- To provide an urban element that has a sculptural approach and contributes to the thematic character of the precinct or sub-precinct

### CONSIDERATIONS/OBJECTIVES

Assess the location of bike rack to the following criteria:

- Proposed planning uses
- Destinations
- Access



### MATERIAL OPTIONS

- Steel
- FINISH Powder coat
- Hot Dip Galvanised
- Corten Steel
- Stainless Steel







### COCKBURN COAST PUBLIC REALM GUIDELINES - JULY 2014

Document Set ID: 5546663 Version: 1, Version Date: 31/01/2017

# P085

typical bike racks for:

typical bike racks for: main street west main street east green street rollinson road beach side plaza heritage plaza green link plaza

typical bike racks for:

west green link

green link west

 green link east mctaggart park

- brt/ltr local road
- district park
- local streets



# D) SELECTIONS

### **Bin Surrounds**



typical bin surrounds for:

- main street west
- main street east
- brt/lrt local road
- rollinson road
- heritage plaza
  green link plaza



### DESIGN INTENT

- Provide bin surrounds to meet the requirement of the management authority
- Utilise colour variation to signify changes in precinct

### CONSIDERATIONS/OBJECTIVES

Assess the location of bins to the following criteria:

- Accessibility for servicing
- Located within main circulation associated with seating/nodal areas
- Site away from seating areas
- Bins adjacent to paths to be located in hardstand areas. Minimum hardstand dimensions to be 500 x 500mm
- Ensure adequate allowance is made for recycling collection/sorting as per local authorities requirements.

### MATERIAL OPTIONS

Steel

- FINISH Powder Coat
- Painted Steel
- Corten Steel
- Galvanised Steel

### typical bin surrounds for:

- green streets
- local streetscockburn road
- beach side plaza
- west green link
- green link west
- areen link east



### Bollard

ROBB JETTY MAIN ST	BRT LOCAL ROAD	COCKBURN ROAD	GREEN ST	POS ST	LOCAL STREETS	RAILWAY ROAD	ROLLINSON ROAD	LANE WAYS	<b>BEACH SIDE PLAZA</b>	DISTRICT PARK	HERITAGE PLAZA	WEST GREEN LINK	<b>GREEN LINK PLAZA</b>	<b>GREEN LINK WEST</b>	GREEN LINK EAST	FORESHORE PARK	MCTAGGART PARK
$\checkmark$			$\checkmark$	$\checkmark$	$\checkmark$	$\checkmark$			$\checkmark$	$\checkmark$	$\checkmark$	$\checkmark$	$\checkmark$	$\checkmark$	$\checkmark$	$\checkmark$	$\checkmark$
				A	DD	RES	SED	)?						YE	S / N	10	

### DESIGN INTENT

- To provide an attractive bollard to be installed into tree wells within road reserves, protect POS areas from vehicle intervention
- To contribute to the character of the precinct through material, colour and design resolution

### CONSIDERATIONS/OBJECTIVES

- Bollards to be located to protect trees in road reserves and to have reflectors to Main Roads WA standards
- Consider collapsible version for maintenance and access purposes

### MATERIAL OPTIONS

Steel

Timber

- FINISH Powder coat
- Galvanised Steel
- Stainless Steel
- Oiled
- Painted

### PO86 COCKBURN COAST PUBLIC REALM GUIDELINES – JULY 2014







typical bollard for: heritage plaza

• green link plaza



typical bollard for: railway road

typical bollard for: west areen link green link west green link east



typical bollard for: mctaggart park



### **Drinking Fountain**



### **DESIGN INTENT**

 Provide a contemporary drinking fountain that contributes to the precinct character and thematic ideas

### CONSIDERATIONS/OBJECTIVES

Drinking Fountains to be located as follows:

- Locate on major circulation routes and at key nodal locations
- Locate where practical to access potable water
- Locate to ensure accessibility outcomes are achieved
- Ensure pet drinking options are incorporated
- Minimise maintenance and vandalism opportunities
- Filtered water option preferable
- Water bottle fill up option preferable

### MATERIAL OPTIONS FINISH

- Steel
- Powder coat
  - Galvanised



- typical drink fountain for:
- west green link green link west
- green link east



### COCKBURN COAST PUBLIC REALM GUIDELINES - JULY 2014

### P087

# D SELECTIONS

### Flag Poles

ROBB JETTY MAIN ST	BRT LOCAL ROAD	COCKBURN ROAD	GREEN ST	POS ST	LOCAL STREETS	RAILWAY ROAD	ROLLINSON ROAD	LANE WAYS	BEACH SIDE PLAZA	DISTRICT PARK	HERITAGE PLAZA	WEST GREEN LINK	GREEN LINK PLAZA	<b>GREEN LINK WEST</b>	GREEN LINK EAST	FORESHORE PARK	MCTAGGART PARK
$\checkmark$		$\checkmark$							~	$\checkmark$	~						
				A	DD	RES	SED	)?						YE	S / N	10	

### DESIGN INTENT

• To provide an attractive and functional pole fit for intended purpose

### MATERIAL OPTIONS Steel

### FINISH

Polished stainless steel

### Handrails

ROBB JETTY MAIN ST	BRT LOCAL ROAD	COCKBURN ROAD	GREEN ST	POS ST	LOCAL STREETS	RAILWAY ROAD	ROLLINSON ROAD	LANE WAYS	<b>BEACH SIDE PLAZA</b>	DISTRICT PARK	HERITAGE PLAZA	WEST GREEN LINK	GREEN LINK PLAZA	GREEN LINK WEST	GREEN LINK EAST	FORESHORE PARK	MCTAGGART PARK
									$\checkmark$	$\checkmark$	$\checkmark$	$\checkmark$	$\checkmark$	$\checkmark$	$\checkmark$	$\checkmark$	$\checkmark$
				A	DD	RES	SED	)?						YE	S / N	10	

### DESIGN INTENT

• provide an attractive and functional handrail that is robust and that contributes to the character of the precinct through material selection

### CONSIDERATIONS/OBJECTIVES

- Incorporate the character intent of the precinct/subprecinct within the handrail design
- Ensure balustrade material is of an appropriate durability for location
- Finish to all handrail systems to be minimum standard Hot dip galvanised steel.
- Handrail should have strong aesthetic correlation to balustrade design
- MATERIAL OPTIONS
- Steel

Timber

- FINISH Powder coat
- Hot Dip Galvanised
- Stainless steel
- Oiled

### Planter Boxes

ROBB JETTY MAIN ST	BRT LOCAL ROAD	COCKBURN ROAD	GREEN ST	POS ST	LOCAL STREETS	RAILWAY ROAD	ROLLINSON ROAD	LANE WAYS	<b>BEACH SIDE PLAZA</b>	DISTRICT PARK	HERITAGE PLAZA	WEST GREEN LINK	<b>GREEN LINK PLAZA</b>	<b>GREEN LINK WEST</b>	<b>GREEN LINK EAST</b>	FORESHORE PARK	MCTAGGART PARK
$\checkmark$																	
	ADDRESSED?													YE	S / N	10	

### DESIGN INTENT

• To contribute to the character of the precinct through material selection and utilise colour variations

### CONSIDERATIONS/OBJECTIVES

- Consider form of existing historical features of the precinct, i.e. dimensions of jetty, abattoir, etc and work with similar forms
- Ensure material is of an appropriate durability for location

### MATERIAL OPTIONS

- FINISH • Rough texture
- Rough
- Concrete

Steel

PO88 COCKBURN COAST PUBLIC REALM GUIDELINES – JULY 2014 Document Set ID: 5546663 Version: 1, Version Date: 31/01/2017

### Seats and Tables



### DESIGN INTENT

• To contribute to the character of the precinct through material selection whilst being robust with a long life cycle

### CONSIDERATIONS/OBJECTIVES

- Incorporate the character intent of the precinct/subprecinct within the furniture selection
- Ensure seats and table material is of an appropriate durability for location
- Should have strong correlation to benches and streetscape furniture suite

### MATERIAL OPTIONS

- Steel
- Concrete
- Timber
- INS FINISH • Hot Dip Galvanised steel
  - Stainless Steel
  - Aluminium
  - Honed concrete
  - Oiled



- typical bench seat for:
- main street west
- main street east
- heritage plaza



typical bench seat for: • heritage plaza • green link plaza

- typical table and bench seat for:
- main street west
- heritage plaza



typical custom bench seat for: • beach side plaza



### COCKBURN COAST PUBLIC REALM GUIDELINES - JULY 2014 PO89



# SELECTIONS



typical custom bench seat for: beach side plaza



typical table and bench seat for:

- west green link
- green link west
- green link east
- mctaggart park



typical custom bench seat for: heritage plaza



typical bench seat for:

- beach side plaza
- west green link
- green link west
- brt/lrt local road
- local road cockburn road
- green link east
  - mctaggart park
- green link east
- green street



typical bench seat for: railway road



typical bench seat for: railway road

PO90COCKBURN COAST PUBLIC REALM GUIDELINES - JULY 2014

### Shower



### DESIGN INTENT

• To contribute to the character of the precinct through material selection whilst being robust with a long life cycle

### CONSIDERATIONS/OBJECTIVES

Showers to be located as follows:

- Locate on major pedestrian access points to the beach
- Locate where practical to access potable water
- Locate to ensure accessibility outcomes are achieved
- Attach to wall to provide shelter
- Low water usage options preferable.
- Allow over provision of drainage.
- Ensure fixtures are integral rather than extruding to minimise vandalism

### MATERIAL OPTIONS

Steel

Stainless steel

FINISH

### Skate Deterrents



### DESIGN INTENT

• To provide an attractive and robust solution to protecting furniture from skate and BMX vandalism

### CONSIDERATIONS/OBJECTIVES

- Ensure material is robust.
- Ensure visual appearance does not dominate custom furniture design.
- Opt for integral option rather than fixed option

MATERIAL OPTIONS

Steel

FINISH

stainless steel/iron



integral skate deterrent



PO91

### COCKBURN COAST PUBLIC REALM GUIDELINES - JULY 2014



# (D) SELECTIONS

### Tree Grates

	ROBB JETTY MAIN ST	BRT LOCAL ROAD	COCKBURN ROAD	GREEN ST	POS ST	LOCAL STREETS	RAILWAY ROAD	ROLLINSON ROAD	LANE WAYS	<b>BEACH SIDE PLAZA</b>	DISTRICT PARK	HERITAGE PLAZA	WEST GREEN LINK	GREEN LINK PLAZA	GREEN LINK WEST	GREEN LINK EAST	FORESHORE PARK	MCTAGGART PARK
	~													$\checkmark$				
ĺ		ADDRESSED?													YE	S / N	10	

### DESIGN INTENT

• To contribute to the character of the precinct through customisation, patterning etc.

### CONSIDERATIONS/OBJECTIVES

- Minimise maintenance and vandalism opportunities.
- Allow for an appropriate amount of permeability in grates to allow water permeation.
- Allow for segmental design to allow for maturation of tree specimen.
- Ensure finish meets trafficable and slip rating requirements
- Ensure irrigation is integrated and seamless
- Allow for root control barriers in accordance with local authority requirements.
- MATERIAL OPTIONS
- Steel

- FINISH Corten steel
- Iron



typical custom tree grates with specific patterning depending on precinct and theming area

### Service Pit Covers

ROBB JETTY MAIN ST	BRT LOCAL ROAD	COCKBURN ROAD	GREEN ST	POS ST	LOCAL STREETS	RAILWAY ROAD	ROLLINSON ROAD	LANE WAYS	<b>BEACH SIDE PLAZA</b>	DISTRICT PARK	HERITAGE PLAZA	WEST GREEN LINK	GREEN LINK PLAZA	<b>GREEN LINK WEST</b>	<b>GREEN LINK EAST</b>	FORESHORE PARK	MCTAGGART PARK
$\checkmark$												$\checkmark$	$\checkmark$	$\checkmark$	$\checkmark$	$\checkmark$	$\checkmark$
	ADDRESSED?													YE	S / N	10	

### DESIGN INTENT

• To be well presented, aligned with paving treatment and in keeping with industrial nature of the precinct

### CONSIDERATIONS/OBJECTIVES

- Must meet vehicle loading requirements
- MATERIAL OPTIONS
- Steel

FINISH Iron

PO92 COCKBURN COAST PUBLIC REALM GUIDELINES – JULY 2014 Document Set ID: 5546663 Version: 1, Version Date: 31/01/2017

### Lighting Street Lighting



### DESIGN INTENT

- To be well presented, easily maintained and discrete on the street
- To be decorative in the following key locations: Robb Jetty Main St, BRT Local Street, Railway Road to enhance precinct

### CONSIDERATIONS/OBJECTIVES

- Must meet local authorities requirements for performance and maintenance
- Street lighting including suitable illumination of traffic management treatments, to the newly created subdivision is to be provided in accordance with Western Power Corporation specification for illumination levels, materials and installation. Lighting design shall be in accordance with the latest edition of Australian Standards AS 1158-2005 and light pole types, colours and light fixtures to be similar and consistent with the adjoining development and approved separately by the City.

development and approved separately by the City.

- Council is moving towards sustainable street lighting, the developer will therefore be encouraged to liaise with Western Power to use fluorescent street lighting, compact fluorescent (CFL) street lighting to reduce energy and green house gas emissions.
- Illumination is not to spill beyond the front building line of the adjacent properties unless required for security purposes.
- Uplighting on streetscapes is not supported.
- Developer is to refer to the Local Authority Lighting Policy for further guidelines.
- All street lights to be Western Power standards except Robb Jetty Main Street and the BRT Local Street, where more decorative fixtures are to be considered.

### MATERIAL OPTIONS

- Steel
- Galvanised Steel

FINISH

- Powder Coat
- Anti corrosive coating



main street west

- main street east
- brt/lrt local street

Dordeaux Etsa style Rocky style Meadow Springs style Western Power Standard lighting for:

- green streets
- local streets
- cockburn road

### COCKBURN COAST PUBLIC REALM GUIDELINES - JULY 2014

# performance reasons

094 COCKBURN COAST PUBLIC REALM GUIDELINES - JULY 2014 Document Set ID: 5546663 Version: 1, Version Date: 31/01/2017

**SELECTIONS** 

**POS** Lighting

ROBB JETTY MAIN ST	BRT LOCAL ROAD	COCKBURN ROAD	GREEN ST	POS ST	LOCAL STREETS	RAILWAY ROAD	ROLLINSON ROAD	LANE WAYS	<b>BEACH SIDE PLAZA</b>	DISTRICT PARK	HERITAGE PLAZA	WEST GREEN LINK	<b>GREEN LINK PLAZA</b>	<b>GREEN LINK WEST</b>	<b>GREEN LINK EAST</b>	FORESHORE PARK	MCTAGGART PARK
												$\checkmark$	$\checkmark$	$\checkmark$	$\checkmark$	$\checkmark$	$\checkmark$
	ADDRESSED?													YE	S / N	10	

### DESIGN INTENT

- To be well presented, easily maintained and discrete on the street
- To be decorative in the following key locations: Beach side Plaza, Heritage Plaza, Green Link Plaza"

### CONSIDERATIONS/OBJECTIVES

- Must meet local authorities requirements for performance and maintenance
- All light fixtures to be LED light fixture
- Flush uplighting at street edge of POS to create distinct entry to parks
- Single outreach, tapered light pole with oval shaped light encasing and LED light fixture. Solar lighting to be considered
- POS lighting to be lit until 11pm each night for activation and security purposes
- Consider powder coating poles to give each POS a distinct character
- Bollard lighting not to be used for maintenance and

- Uplighting in POS is general not supported, however consideration will be given to feature uplighting on submission of lighting designs.
- Developer is to refer to the Local Authority Lighting Policy for further guidelines.
- Lighting to District Park to be 'fit for use' lighting design to allow night activities to take place. Lux levels to be determined with the City's input.
- Designers must refer to the City of Cockburn Open spaces Lighting Guidelines for additional information.

### MATERIAL OPTIONS Steel

FINISH Galvanised Steel with powder coat option



typical street lighting for: beach side plaza



typical street lighting for: heritage plaza

green link plaza



- typical street lighting for:
- west green link
- green link west
- green link east
- mctaggart park

### Play Elements Adventure Play

ROBB JETTY MAIN ST	BRT LOCAL ROAD	COCKBURN ROAD	GREEN ST	POS ST	LOCAL STREETS	RAILWAY ROAD	ROLLINSON ROAD	LANE WAYS	<b>BEACH SIDE PLAZA</b>	DISTRICT PARK	HERITAGE PLAZA	WEST GREEN LINK	<b>GREEN LINK PLAZA</b>	<b>GREEN LINK WEST</b>	<b>GREEN LINK EAST</b>	FORESHORE PARK	MCTAGGART PARK
												~					
	ADDRESSED?													YE	S / I	NO	

### DESIGN INTENT

- To create play environments that blend natural materials, features, and indigenous vegetation with creative landforms to create purposely complex interplays of natural, environmental objects in ways that challenge and fascinate and educate children
- To enhance the overall themes of the precinct or sub-precinct

### CONSIDERATIONS/OBJECTIVES

- To be located in key positions relative to pedestrian access, vehicles networks and POS location
- Ensure playground is integrated with sheltered areas that protect from sun and rain
- The design of playgrounds should minimise maintenance and vandalism opportunities
- Design of the playground should strongly reflect the themes and character of the precinct
- All playgrounds should have appropriate structural engineering sign off

- Should be meet Australian Standards
- Should explore opportunities to integrate artwork, seating, bbq's, bins, picnic settings etc.
- Play components may include earth shapes (sculptures), environmental art, indigenous vegetation, boulders or other rock structures, dirt and sand, natural fences (stone, willow, wooden), textured pathways, and natural water features
- Equal opportunity for access should be considered in the design and location of play spaces.

### MATERIAL OPTIONS

- Timber
- FINISH rustic
- Steel
- Concrete
- Stone
- Found objects





### COCKBURN COAST PUBLIC REALM GUIDELINES – JULY 2014 PO95

# D SELECTIONS

Playgrounds

ROBB JETTY MAIN ST	BRT LOCAL ROAD	COCKBURN ROAD	GREEN ST	POS ST	LOCAL STREETS	RAILWAY ROAD	ROLLINSON ROAD	LANE WAYS	<b>BEACH SIDE PLAZA</b>	DISTRICT PARK	HERITAGE PLAZA	WEST GREEN LINK	GREEN LINK PLAZA	GREEN LINK WEST	GREEN LINK EAST	FORESHORE PARK	MCTAGGART PARK
												$\checkmark$			~		$\checkmark$
	ADDRESSED?													YE	S / N	10	

### DESIGN INTENT

- To create play environments that promote community engagement, interaction, education, development of physical coordination, strength, and flexibility, as well as providing recreation and enjoyment
- To enhance the overall themes of the precinct or subprecinct

### CONSIDERATIONS/OBJECTIVES

- To be located in key positions relative to pedestrian access, vehicles networks and POS location
- Ensure playground is integrated with sheltered areas that protect from sun and rain
- The design of playgrounds should minimise maintenance and vandalism opportunities
- Design of the playground should strongly reflect the themes and character of the precinct
- All playgrounds should have appropriate structural engineering sign off
- Should be meet Australian Standards

- Should explore opportunities to integrate artwork, seating, bbq's, bins, picnic settings etc.
- Should consider proximity and integration of additional elements such as exercise equipment, sports facilities (soccer pitches, half basketball courts etc) to further promote a community feel
- Equal opportunity for access should be considered in the design and location of play spaces.

FINISH

As per manufacturers

specifications

### MATERIAL OPTIONS

- Sustainable plastics
- Steel
- Concrete
- Stone
- Found objects







# P096 COCKBURN COAST PUBLIC REALM GUIDELINES – JULY 2014 Document Set ID: 5546663

Version: 1, Version Date: 31/01/2017

### Public Art Public Art



### DESIGN INTENT

• The Pubic Art Strategy shall set out the framework to enhance precinct through the appropriate integration of public art within the Development Area by detailing the following:

(i) Influences for public art and possible public art themes for each precinct;

(ii) Indicative locations for artworks where they will enhance the amenity and the interpretation of the public realm, contribute to way finding, and enhance the sense of place;

(iii) Management arrangements and responsibilities for public art

### CONSIDERATIONS/OBJECTIVES

 Should consider covering a broad range of options for artists to interact with the built and natural environment across the Cockburn Coast development.

This includes options for the integration of artworks into the fabric of buildings and urban infrastructure of all types.

- Developing integrated options for artworks for building facades, streetscape elements and road infrastructure can provide a cost effective option with the artwork funds value adding to the capital works budget.
- Integrated artworks should result from collaboration between artist and architect, urban designer or landscape architect.
- The approach to stand alone projects should have a strong focus on the quality of the artist's concept and sense of place. Such works as sculptural features and landmarks can provide significant focal points and precinct identifiers.
- In addition to the direct interpretation of a place and its history through interpretive signage and commemorative features, there is a role for artworks that creatively explore a place's past and the stories of a community. Artists can be commissioned to create works that, while not addressing history in a didactic form, explore themes of relevance to local histories.

- Consultation required with the Cockburn Aboriginal Reference Group for all major artworks.
- Consultation required with the Cockburn Reference Group for all major artworks.
- Ensure artworks are in keeping with heritage items and 'add value' to its location and the precinct as a whole.
- Ensure materials are sustainable and maximise opportunities to recycle/up-cycle where possible.
- Ensure local artists are engaged where appropriate to ensure a local sense of place is maximised.

### MATERIAL OPTIONS

Refer to 'Cockburn Coast Public Art Strategy' by Place Partners, March 2012 for exemplars and additional information.



# (D) SELECTIONS

### Street signa

Street signage

ROBB JETTY MAIN ST	BRT LOCAL ROAD	COCKBURN ROAD	GREEN ST	POS ST	LOCAL STREETS	RAILWAY ROAD	ROLLINSON ROAD	LANE WAYS	<b>BEACH SIDE PLAZA</b>	DISTRICT PARK	HERITAGE PLAZA	WEST GREEN LINK	GREEN LINK PLAZA	GREEN LINK WEST	GREEN LINK EAST	FORESHORE PARK	MCTAGGART PARK
$\checkmark$																	
ADDRESSED?														YE	S / N	NO	

### POS signage

ROBB JETTY MAIN ST	BRT LOCAL ROAD	COCKBURN ROAD	GREEN ST	POS ST	LOCAL STREETS	RAILWAY ROAD	ROLLINSON ROAD	LANE WAYS	<b>BEACH SIDE PLAZA</b>	DISTRICT PARK	HERITAGE PLAZA	WEST GREEN LINK	<b>GREEN LINK PLAZA</b>	<b>GREEN LINK WEST</b>	<b>GREEN LINK EAST</b>	FORESHORE PARK	MCTAGGART PARK
	ADDRESSED? YES / NO																

### DESIGN INTENT

• To provide effective street signage that meets the requirements of the local authority

### CONSIDERATIONS/OBJECTIVES

- Street name plates be constructed using 200mm blades with 100mm or 150mm letters, coloured with blue letters on a reflective white background and, where practical, incorporating 50mm blue house numbers and Council's Corporate Logo (as per City of Cockburn Specification Policy).
- Minimise clutter
- Integrate way finding and interpretive artwork into signage strategy

### MATERIAL OPTIONS

Steel

FINISH • As required

### DESIGN INTENT

 To provide effective signage to each POS that clearly defines and identifies the POS and its location within the precinct.

### CONSIDERATIONS/OBJECTIVES

- The subdivision developer shall furnish and install a park name sign for each new POS site developed by the subdivision process.
- The City has resolved in its Aboriginal Reconciliation Action Plan to list an Aboriginal/English
- dictionary the reverse side of its parks name sign. • Minimise clutter
- Integrate way finding and interpretive artwork into signage strategy

### MATERIAL OPTIONS

- S FINISH
- Timber
- Steel
- Concrete

PO98 COCKBURN COAST PUBLIC REALM GUIDELINES – JULY 2014 Document Set ID: 5546663

Version: 1, Version Date: 31/01/2017

### Structures Shelters



MATERIAL OPTIONS

- Timber Steel
- Concrete
- Rustic

FINISH

### **DESIGN INTENT**

- To provide shelters that are unique to the precinct or sub-precinct and enhance the overall character of the precinct
- To provide public amenity that contributes to the activation of Public Open Space

### CONSIDERATIONS/OBJECTIVES

- To be located in key positions relative to pedestrian access, vehicles networks and POS location
- Ensure shelter materials are of an appropriate durability for location
- The design of shelters should minimise maintenance and vandalism opportunities
- Design of the shelter should strongly reflect the themes and character of the precinct
- All shelters should have appropriate structural engineering sign off
- Should be meet Australian Standards
- Should explore opportunities to integrate artwork, seating, bbq's, bins, picnic settings etc.



### COCKBURN COAST PUBLIC REALM GUIDELINES - JULY 2014

P099



# D) SELECTIONS

Walls

ROBB JETTY MAIN ST	BRT LOCAL ROAD	COCKBURN ROAD	GREEN ST	POS ST	LOCAL STREETS	RAILWAY ROAD	ROLLINSON ROAD	LANE WAYS	<b>BEACH SIDE PLAZA</b>	DISTRICT PARK	HERITAGE PLAZA	WEST GREEN LINK	<b>GREEN LINK PLAZA</b>	<b>GREEN LINK WEST</b>	<b>GREEN LINK EAST</b>	FORESHORE PARK	MCTAGGART PARK
												$\checkmark$	√	~	√	$\checkmark$	~
	ADDRESSED?													YE	S / N	10	

### BEACH SIDE PLAZA



wall material\_ formed concrete walls

### HERITAGE PLAZA



wall material\_ chunky timber walls

wall material

recycled brick walls



wall material\_ random limestone

### **GREEN LINK & MCTAGGART PARK**



wall material\_ formed concrete walls



wall material\_ corten steel cladding

### DESIGN INTENT

- To reflect the strong heritage of the site
- To reflect the existing materiality of the site

### CONSIDERATIONS/OBJECTIVES


- All walls to have appropriate structural engineering sign off
- Ensure wall materials are of an appropriate durability for location
- Should explore opportunities to integrate seating, wall mounted bins, signage and artwork
- Should be meet Australian Standards
- Consider and adopt skate-able edges to walls.

### MATERIAL OPTIONS

Varying

FINISH

- ConcreteStone
- Gabion (maximum
- 600mm high restriction)
- Brick
- Limestone





wall material\_ formed concrete walls







### DESIGN INTENT

- To reflect the strong heritage of the site
- To reflect the existing materiality of the site
- To be located where views are maximised back to ocean


### CONSIDERATIONS/OBJECTIVES

- All stairs to have appropriate structural engineering sign off
- Ensure stair materials are of an appropriate durability for location
- Should explore opportunities to integrate seating, signage and artwork
- Should be meet Australian Standards
- Should have varying degrees of formality, i.e. stone clad stairs vs. informal timber and stabilised gravel stairs

### MATERIAL OPTIONS Timber

FINISH • As required

- Steel
- Concrete
- Stabilised gravel





### COCKBURN COAST PUBLIC REALM GUIDELINES - JULY 2014 PO101



# **(D)** SELECTIONS

### Bridges/boardwalks

ROBB JETTY MAIN ST	BRT LOCAL ROAD	COCKBURN ROAD	GREEN ST	POS ST	LOCAL STREETS	RAILWAY ROAD	ROLLINSON ROAD	LANE WAYS	<b>BEACH SIDE PLAZA</b>	DISTRICT PARK	HERITAGE PLAZA	WEST GREEN LINK	GREEN LINK PLAZA	<b>GREEN LINK WEST</b>	<b>GREEN LINK EAST</b>	FORESHORE PARK	MCTAGGART PARK
												$\checkmark$	$\checkmark$	$\checkmark$	$\checkmark$		
	ADDRESSED?													YE	S / N	10	

### DESIGN INTENT

- To enhance the overall character of the precinct or sub-precinct
- Should provide passage through drainage basins and maximise opportunities to pause and ponder

### CONSIDERATIONS/OBJECTIVES

- All bridges to have appropriate structural engineering sign off
- Ensure bridge materials are of an appropriate durability for location
- Should explore opportunities to integrate seating, signage and artwork, shelters
- Should be meet Australian Standards
- Should take interesting paths through site rather than be lineal and straight
- Should explore use of sustainable materials

### MATERIAL OPTIONS FINISH

- Timber
- Oiled
- Steel and steel meshes Galvanised, corten
- Composite Timbers
- Composite Timbers







### PO102 COCKBURN COAST PUBLIC REALM GUIDELINES – JULY 2014 Document Set ID: 5546663 Version: 1, Version Date: 31/01/2017

This page has been intentionally left blank



### COCKBURN COAST PUBLIC REALM GUIDELINES – JULY 2014

P0103

# Image: Strate Treatments (Hard) Surface Treatments (Hard) Edge restraints Image: Strate Strat

### Paving

ROBB JETTY MAIN ST	BRT LOCAL ROAD	COCKBURN ROAD	GREEN ST	POS ST	LOCAL STREETS	RAILWAY ROAD	ROLLINSON ROAD	LANE WAYS	<b>BEACH SIDE PLAZA</b>	DISTRICT PARK	HERITAGE PLAZA	WEST GREEN LINK	<b>GREEN LINK PLAZA</b>	<b>GREEN LINK WEST</b>	<b>GREEN LINK EAST</b>	FORESHORE PARK	MCTAGGART PARK
$\checkmark$	\vee \sigma\$         \vee \sigma\$<												$\checkmark$	$\checkmark$	~	$\checkmark$	$\checkmark$
	ADDRESSED?													YE	S / N	10	

### DESIGN INTENT

• To provide a robust and durable solution to separating surfaces varying in materiality

### CONSIDERATIONS/OBJECTIVES

- Ensure materials are of an appropriate durability for location
- Should be meet Australian Standards
- Should minimise maintenance and vandalism opportunities
- Should explore use of sustainable materials
- Should explore opportunities to be custom designed in key locations to add to the overall character of the precinct or sub-precinct

### MATERIAL OPTIONS FINISH

- Concrete
- Steel

# ROBB JETTY MAIN S BIT LOCAL ROAD BIT LOCAL ROAD COCKBURN ROAD POS ST ROLLINSON ROAD BEACH SIDE PLAZA BEACH SIDE PLAZA BEACH SIDE PLAZA <t

- DESIGN INTENT
- To provide adequate surface finishes that meet the requirements of varying uses such as pedestrian activity, cycleways and vehicles
- Should be of varying materials, finishes and patterns to establish streetscape and POS hierarchy's within the precinct

### CONSIDERATIONS/OBJECTIVES

- Ensure materials are of an appropriate durability for location
- Should be meet Australian Standards
- Should minimise maintenance and vandalism opportunities
- Should explore use of sustainable materials
- Should explore opportunities to integrate artwork
- Should clearly establish and help delineate between differing uses, i.e. cycle path vs. pedestrian path
- Should be sufficiently engineered to withstand service vehicle loadings

- Should meet the appropriate slip ratings
- MATERIAL OPTIONS
- Poured concrete
- Decorative poured
- Decorative concrete pavers
- Liquid limestone
- Red asphalt
- Stabilised gravel
- BroomWashed Aggregate

FINISH

- Milled
- Compacted

PO104 COCKBURN COAST PUBLIC REALM GUIDELINES – JULY 2014 Document Set ID: 5546663 Version: 1, Version Date: 31/01/2017

### ROBB JETTY MAIN ST WEST





red/grey granite


shared path\_ red/grey granite

### BRT/LRT LOCAL ROAD



feature paving\_ milled concrete pavers

concrete pavers




parking bays\_

red/grey granite

road surface\_ asphalt

### **GREEN STREET**



shared path\_ washed aggregate concrete



road surface\_ asphalt



parking bays\_ red asphalt

### ROBB JETTY MAIN ST EAST





parking bays\_

grey granite



### POS STREET


shared path\_

red/grey granite

COCKBURN ROAD



shared path\_ light coloured granite pavers





### COCKBURN COAST PUBLIC REALM GUIDELINES - JULY 2014

asphalt

Document Set ID: 5546663 Version: 1, Version Date: 31/01/2017

# P0105



### road surface\_ asphalt



road surface\_

grey granite







# **SELECTIONS**

### LOCAL STREETS







### concrete

**ROLLINSON ROAD** 



shared path\_ washed aggregate concrete





asphalt



parking bays\_ red asphalt

parking bays\_

red asphalt

### DISTRICT PARK



shared path\_ washed aggregate concrete



shared path\_ recycled brick



surface treatment\_ stabilised gravel

### **RAILWAY ROAD**





shared path\_ washed aggregate concrete

**BEACH SIDE PLAZA** 

### paving inlays\_ repetition of long, narrow paves

road surface\_ asphalt







shared path\_ washed aggregate concrete

timber boardwalks

surface treatment stabilised gravel

### HERITAGE PLAZA

grey granite cobbles





recycled brick




surface treatment\_ stabilised gravel

### P0106 COCKBURN COAST PUBLIC REALM GUIDELINES - JULY 2014

### **GREEN LINK**





washed aggregate concrete timber boardwalks

### FORESHORE RECREATIONAL PARK



washed aggregate

concrete

surface treatment\_ stabilised gravel



surface treatment\_ stabilised gravel

### **GREEN LINK PLAZA**

grey granite cobbles





shared path & median\_ milled concrete pavers

surface treatment\_ stabilised gravel



shared path\_ washed aggregate concrete









### P0107 COCKBURN COAST PUBLIC REALM GUIDELINES - JULY 2014



# D SELECTIONS

### Surface Treatments (Soft) Turf

ROBB JETTY MAIN ST	BRT LOCAL ROAD	COCKBURN ROAD	GREEN ST	POS ST	LOCAL STREETS	RAILWAY ROAD	ROLLINSON ROAD	LANE WAYS	<b>BEACH SIDE PLAZA</b>	DISTRICT PARK	HERITAGE PLAZA	WEST GREEN LINK	GREEN LINK PLAZA	<b>GREEN LINK WEST</b>	GREEN LINK EAST	FORESHORE PARK	MCTAGGART PARK
													$\checkmark$	$\checkmark$	$\checkmark$	$\checkmark$	V
				A	DD	RES	SED	)?						YE	S / N	10	

### Mulch

ROBB JETTY MAIN ST	BRT LOCAL ROAD	COCKBURN ROAD	GREEN ST	POS ST	LOCAL STREETS	RAILWAY ROAD	ROLLINSON ROAD	LANE WAYS	BEACH SIDE PLAZA	DISTRICT PARK	HERITAGE PLAZA	WEST GREEN LINK	GREEN LINK PLAZA	GREEN LINK WEST	GREEN LINK EAST	FORESHORE PARK	MCTAGGART PARK
$\checkmark$	$\checkmark  \checkmark  \checkmark  \checkmark  \checkmark  \checkmark  \checkmark  \checkmark  \checkmark  \checkmark $											$\checkmark$	$\checkmark$	$\checkmark$	~	$\checkmark$	~
	ADDRESSED?													YE	S / N	0	

### DESIGN INTENT

• To provide a low cost surface treatment to POS areas which allows activity to occur

.

### CONSIDERATIONS/OBJECTIVES

- Should be adequately irrigated
- Should be meet Australian Standards

### MATERIAL OPTIONS FINISH

Kikuyu pennisetum

### DESIGN INTENT

• "To provide an organic matter that promotes growth in planted areas

FINISH

### CONSIDERATIONS/OBJECTIVES

- Should meet Australian Standards
- MATERIAL OPTIONS
- Wood Chip
- Granitic sands

### Shrub Planting

ROBB JETTY MAIN ST	BRT LOCAL ROAD	COCKBURN ROAD	GREEN ST	POS ST	LOCAL STREETS	RAILWAY ROAD	ROLLINSON ROAD	LANE WAYS	<b>BEACH SIDE PLAZA</b>	DISTRICT PARK	HERITAGE PLAZA	WEST GREEN LINK	<b>GREEN LINK PLAZA</b>	<b>GREEN LINK WEST</b>	GREEN LINK EAST	FORESHORE PARK	MCTAGGART PARK
$\checkmark$	$\checkmark$												$\checkmark$	$\checkmark$	~	$\checkmark$	~
	ADDRESSED?													YE	S / N	10	

### DESIGN INTENT

- To provide planted areas that promote flora and fauna biodiversity
- Planting palettes should enhance the character of the precinct of sub-precinct

### CONSIDERATIONS/OBJECTIVES

- Should be meet Australian Standards
- Should minimise maintenance and vandalism opportunities
- Should assist in surveillance within POS areas, i.e. does not interfere with sight lines through POS
- Should consider interface with property boundaries and streetscapes
- Should be adequately irrigated and promote Water Sensitive Urban Design principles

### MATERIAL OPTIONS FINISH

• Mix of native and exotic species suited to conditions

### O1O8 COCKBURN COAST PUBLIC REALM GUIDELINES – JULY 2014

### Additional Water Play



### DESIGN INTENT

• To provide an interactive, water sensitive design element that reflects the scale of the existing heritage listed chimney stack, and to assist with activating the Heritage Plaza.

### CONSIDERATIONS/OBJECTIVES

- Public health and safety
- Ensure water meets requirements fit for public consumption
- The design of water features should minimise maintenance and vandalism opportunities
- Design of the water features should strongly reflect the themes and character of the precinct
- Should reflect the scale of the heritage listed chimney stack
- Should be interactive to assist with activation
- Should promote sound water sensitive urban design principles.



### COCKBURN COAST PUBLIC REALM GUIDELINES - JULY 2014 PO109



# D) SELECTIONS

### Skate Park

ROBB JETTY MAIN ST	BRT LOCAL ROAD	COCKBURN ROAD	GREEN ST	POS ST	LOCAL STREETS	RAILWAY ROAD	ROLLINSON ROAD	LANE WAYS	<b>BEACH SIDE PLAZA</b>	DISTRICT PARK	HERITAGE PLAZA	WEST GREEN LINK	GREEN LINK PLAZA	<b>GREEN LINK WEST</b>	GREEN LINK EAST	FORESHORE PARK	MCTAGGART PARK
																	$\checkmark$
	ADDRESSED?													YE	S / I	10	

### DESIGN INTENT

• To provide an purpose built, activated, public space that promotes recreation and gathering in the precinct.

### CONSIDERATIONS/OBJECTIVES

- Public health and safety
- Should be meet Australian Standards
- Consider integration with overhead pedestrian bridge
- Consider interface with railway corridor
- Consider interface with potential adventure playground
- Ensure design promotes the themes of the precinct or sub-precinct
- Ensure adequately lit, using sustainable lighting sources, to allow night activation

### MATERIAL OPTIONS

Concrete

TimberBricks

- FINISH Polished
- Sanded and sealed
- .









### Designated Dog Park

ROBB JETTY MAIN ST	BRT LOCAL ROAD	COCKBURN ROAD	GREEN ST	POS ST	LOCAL STREETS	RAILWAY ROAD	ROLLINSON ROAD	LANE WAYS	<b>BEACH SIDE PLAZA</b>	DISTRICT PARK	HERITAGE PLAZA	WEST GREEN LINK	<b>GREEN LINK PLAZA</b>	<b>GREEN LINK WEST</b>	<b>GREEN LINK EAST</b>	FORESHORE PARK	MCTAGGART PARK
																$\checkmark$	$\checkmark$
	ADDRESSED?													YE	S / I	10	

### DESIGN INTENT

• To provide designated areas to exercise dogs in a parkland setting.

### CONSIDERATIONS/OBJECTIVES

- Design will be meet Australian Standards
- Adequately fenced to segregate dog areas from nondog areas
- Integrated dog play/exercise equipment
- Should minimise maintenance and vandalism opportunities
- Should assist in surveillance within POS areas, i.e. does not interfere with sight lines through POS
- Should consider interface with property boundaries and streetscapes

### MATERIAL OPTIONS

- Considered on design submission
- FINISH
  - Considered on design submission

### PO110 COCKBURN COAST PUBLIC REALM GUIDELINES – JULY 2014 Document Set ID: 5546663

Version: 1, Version Date: 31/01/2017

### Sporting amenity

ROBB JETTY MAIN ST	BRT LOCAL ROAD	COCKBURN ROAD	GREEN ST	POS ST	LOCAL STREETS	RAILWAY ROAD	ROLLINSON ROAD	LANE WAYS	<b>BEACH SIDE PLAZA</b>	DISTRICT PARK	HERITAGE PLAZA	WEST GREEN LINK	<b>GREEN LINK PLAZA</b>	<b>GREEN LINK WEST</b>	<b>GREEN LINK EAST</b>	FORESHORE PARK	MCTAGGART PARK
	✓ ✓ ✓																
	ADDRESSED?													YE	S / N	10	

### DESIGN INTENT

• To provide supplementary sporting amenity in the District Park which helps to activate the POS

### CONSIDERATIONS/OBJECTIVES

- Will be meet Australian Standards
- Will be adequately fenced to ensure contained and protected
- Will be adequately lit to allow night activation
- Will have adequate amounts of seating, bins, and drinking fountains
- Will have pedestrian and vehicular access.

### MATERIAL OPTIONS

Bitumen

FINISH Coloured





### Fitness Circuit Equipment

ROBB JETTY MAIN ST	BRT LOCAL ROAD	COCKBURN ROAD	GREEN ST	POS ST	LOCAL STREETS	RAILWAY ROAD	ROLLINSON ROAD	LANE WAYS	BEACH SIDE PLAZA	DISTRICT PARK	HERITAGE PLAZA	WEST GREEN LINK	GREEN LINK PLAZA	GREEN LINK WEST	GREEN LINK EAST	FORESHORE PARK	MCTAGGART PARK
										√		$\checkmark$	√	$\checkmark$	√		
	ADDRESSED?													YE	S / N	10	

### DESIGN INTENT

• To provide an outdoor network of exercise equipment that promotes a healthy lifestyle and helps activate the POS areas.

### CONSIDERATIONS/OBJECTIVES

- Should be meet Australian Standards.
- Minimum 200m spacings in between each exercise station.
- Should minimise maintenance and vandalism opportunities
- Should assist in surveillance within POS areas, i.e. does not interfere with sight lines through POS
- Exercise equipment should be long lasting and durable.
- MATERIAL OPTIONS

  Sustainable plastics
- FINISH



### COCKBURN COAST PUBLIC REALM GUIDELINES - JULY 2014

Steel

## P0111



# D SELECTIONS

### Drainage Basins

ROBB JETTY MAIN ST	<b>BRT LOCAL ROAD</b>	COCKBURN ROAD	GREEN ST	POS ST	LOCAL STREETS	RAILWAY ROAD	ROLLINSON ROAD	LANE WAYS	<b>BEACH SIDE PLAZA</b>	✓ DISTRICT PARK	HERITAGE PLAZA	WEST GREEN LINK	GREEN LINK PLAZA	GREEN LINK WEST	GREEN LINK EAST	FORESHORE PARK	MCTAGGART PARK
	ADDRESSED?													YE	S / I	10	



### DESIGN INTENT

• To provide locations for water inundation that assist with the development functionality with a naturalistic aesthetic, and helps promote flora and fauna diversity.

### CONSIDERATIONS/OBJECTIVES

- Public health and safety
- Should be meet Australian Standards
- Consider pedestrian networks
- Ensure planting selections are able to withstand water inundation
- Ensure planting selections promote diversity and encourage fauna habitation.
- Ensure design promotes the themes of the precinct or sub-precinct
- Ensure adequately lit, using sustainable lighting sources, to allow night activation
- Ensure standing/still water is filtrated
- Consider water circulation





### Swales

ROBB JETTY MAIN ST	BRT LOCAL ROAD	COCKBURN ROAD	GREEN ST	POS ST	LOCAL STREETS	RAILWAY ROAD	ROLLINSON ROAD	LANE WAYS	<b>BEACH SIDE PLAZA</b>	DISTRICT PARK	HERITAGE PLAZA	WEST GREEN LINK	GREEN LINK PLAZA	<b>GREEN LINK WEST</b>	GREEN LINK EAST	FORESHORE PARK	MCTAGGART PARK
$\checkmark$	$\checkmark \qquad \checkmark \qquad$																
	ADDRESSED?													YE	S / I	10	

### DESIGN INTENT

• To provide locations for water inundation that assist with the development functionality with a naturalistic aesthetic, and helps promote flora and fauna diversity.

### CONSIDERATIONS/OBJECTIVES

- Public health and safety
- Should be meet Australian Standards
- Consider pedestrian networks
- Ensure planting selections are able to withstand water inundation
- Ensure planting selections promote diversity and encourage fauna habitation.
- Ensure design promotes the themes of the precinct or sub-precinct
- Ensure adequately lit, using sustainable lighting sources, to allow night activation
- Ensure standing/still water is filtrated
- Consider water circulation

PO112 COCKBURN COAST PUBLIC REALM GUIDELINES – JULY 2014 Document Set ID: 5546663 Version: 1, Version Date: 31/01/2017







COCKBURN COAST PUBLIC REALM GUIDELINES – JULY 2014

### Document Set ID: 5546663 Version: 1, Version Date: 31/01/2017

P0113

This page has been intentionally left blank